LABORATORIES

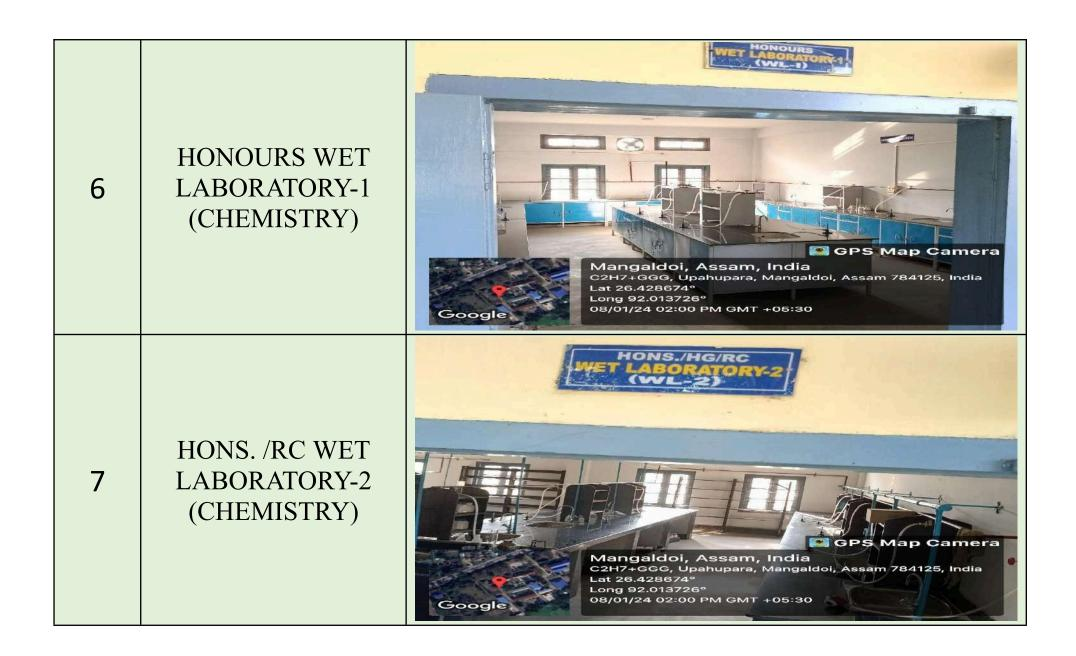
SL.	DEPARTMENT	PHOTOS
1	LABORATORY-I (BOTANY)	Mangaldoi, Assam, India C2H7+8P7, College Nagar, Mangaldoi, Pakabangipara, Assam 784529, India Lat 26.428254* Long 92.014137* 08/01/24 02:27 PM CMT +06:30 Google

LABORATORY-2 (BOTANY) GPS Map Camera Mangaldoi, Assam, India C2H7+8P7, College Nagar, Mangaldoi, Pakabangipara, Assam 784529, India Lat 26.428254° Long 92.014137° 08/01/24 02:28 PM GMT +05:30 Google HERBARIUM XYLARIUM PLANT PHYSIOLOGY BIOCHEMISTRY LAB **PLANT** PHYSIOLOGY & **BIOCHEMISTRY** LABORATORY (BOTANY) GPS Map Camera Mangaldoi, Assam, India Mangaldoi, Assam, India C2H7+8P7, College Nagar, Mangaldol, Pakabangipara, Assa C2H7+8P7, College Nagar, Mangalo 784529, India 784529, India Lat 26.428254° Lat 26.428254° Long 92.014137° Long 92.014137* 08/01/24 02:28 PM GMT +05:30 08/01/24 02:30 PM GMT +05:30

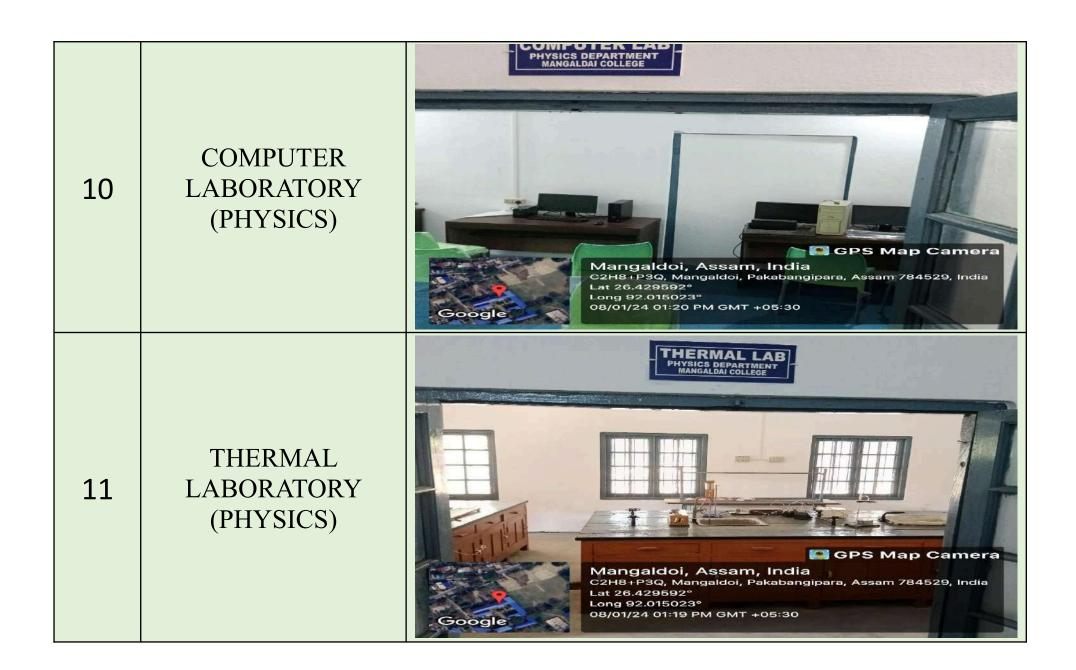


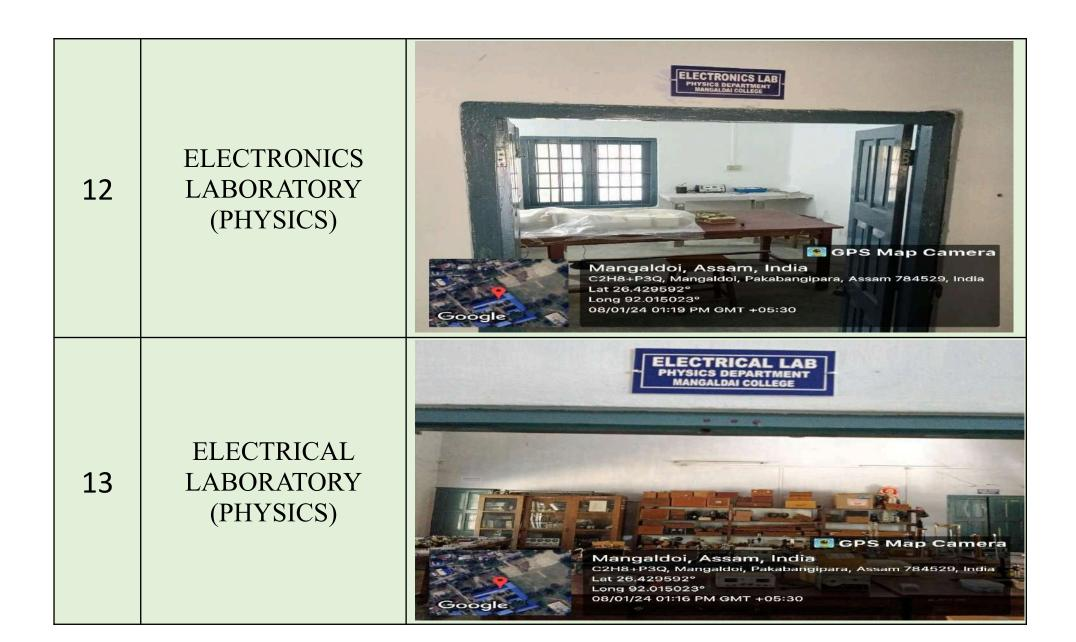
DRY LABORATORY
(DL) INSTRUMENT
FACILITY (IF)
STORE
(CHEMISTRY)



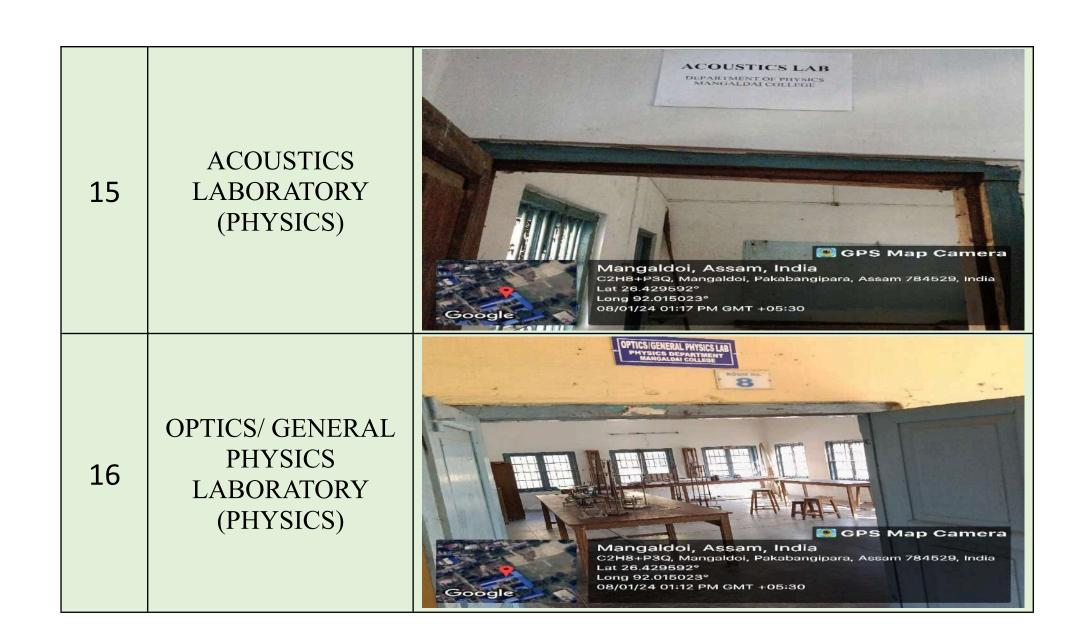












LABORATORY (Medical Lab & 17 Molecular Diagnostic Technology) GPS Map Camera Mangaldoi, Assam, India C2H8+P3Q, Mangaldoi, Pakabangipara, Assam 784529, India Lat 26.429592° Long 92.015023° 08/01/24 12:48 PM GMT +05:30 LABORATORY (FOOD 18 **PROCESSING** TECHNOLOGY) GPS Map Camera Mangaldoi, Assam, India C2H8+P3Q, Mangaldoi, Pakabangipara, Assam 784529, India Long 92.015023° 08/01/24 12:52 PM GMT +05:30

GEOGRAPHIC INFORMATION 19 **SYSTEM** (GEOGRAPHY) GPS Map Camera Mangaldoi, Assam, India C2H8+P3Q, Mangaldoi, Pakabangipara, Assam 784529, India Lat 26.429094° Long 92.015211° 08/01/24 12:16 PM GMT +05:30 LABORATORY-I 20 (COMPUTER SCIENCE & IT) GPS Map Car Mangaldoi, Assam, India C2H7+MWF, college, Mangaldoi, Pakabangipara, Assam 784529, India Lat 26.429199° Long 92.014828° 19/01/24 10:52 AM GMT +05:30

LABORATORY-II (COMPUTER 21 SCIENCE & IT) GPS Map Camera Mangaldoi, Assam, India C2H8+P3Q, Mangaldoi, Pakabangipara, Assam 784529, India Lat 26.429275° Long 92.015129° 09/01/24 11:00 AM GMT +05:30 **IOT HARDWARE** LABORATORY 22 (COMPUTER SCIENCE & IT) Mangaldoi, AS, India
Mangaldoi Part, Mangaldoi, 784529, AS, India
Lat 26, 429225, Long 92, 014836
02/03/2024 01:23 PM GMT+05:30
Note: Captured by GPS Map Camera

